

• our village • our vision • our voice •

# MEDBOURNE NEIGHBOURHOOD PLAN

## Referendum Version - May 2018

# Appendix 13

# Larger Size Maps

hyperlinked from main document Medbourne Neighbourhood Plan

CLICK HERE TO RETURN



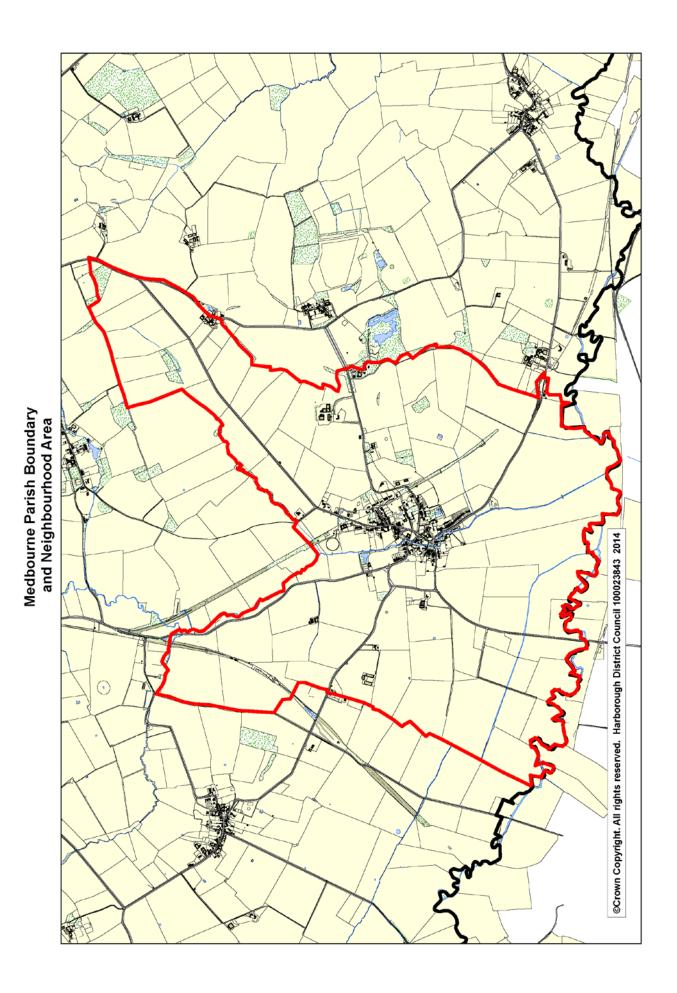


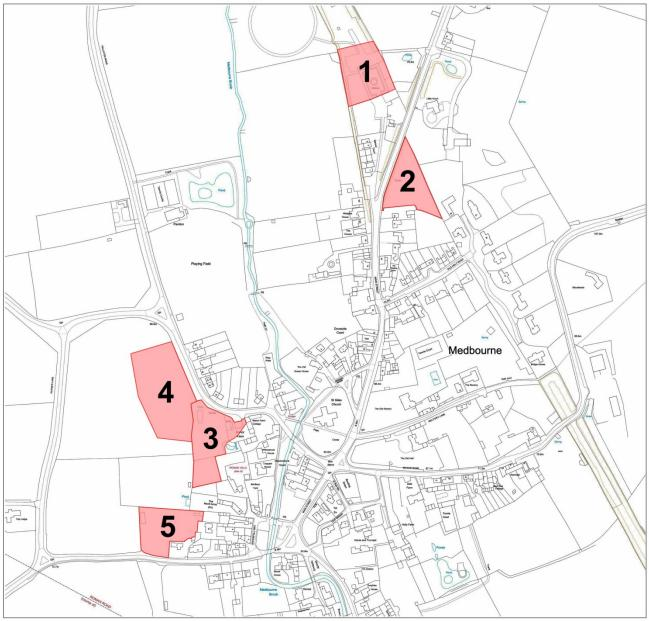
Copyright © Medbourne Parish Council, 2018

# Medbourne Neighbourhood Plan

# Larger Size Maps

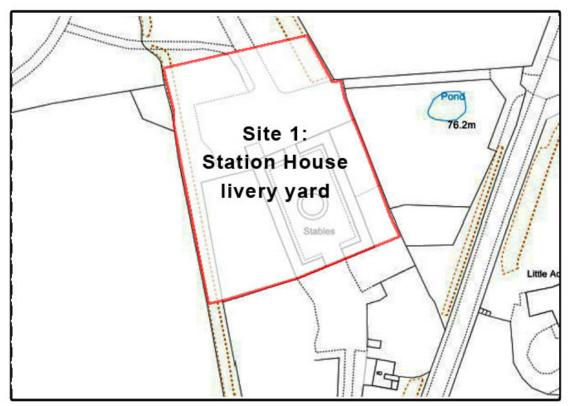
Neighbourhood Plan Area Map	Page 2
Housing Allocations – Location Map	Page 3
Housing Allocations – Site 1 and Site 2	Page 4
Housing Allocations – Site 3 and 4	Page 5
Housing Allocations – Site 5	Page 6
Limits to Development Map	Page 7
Local Green Space – Location Map	Page 8
Local Green Space – Site a and b	Page 9
Local Green Spaces – Site c	Page 10
Other Sites of Environmental Significance - Locations	Page 11
Other Sites of Environmental Significance – j & k	Page 12
Other Sites of Environmental Significance – d-h, I & n	Page 13
Other Sites of Environmental Significance – e-i	Page 14
Other Sites of Environmental Significance – f, h and I	Page 15
Important Open Spaces – Location Map	Page 16
Important Open Spaces – Sites o, p, r & t	Page 17
Important Open Spaces – Sites q, s, t &u	Page 18
Important Open Spaces – Sites v & w	Page 19
Local Heritage List – Buildings and Structures Map	Page 20
Pedestrian Footpaths and Rights of Way Map	Page 21



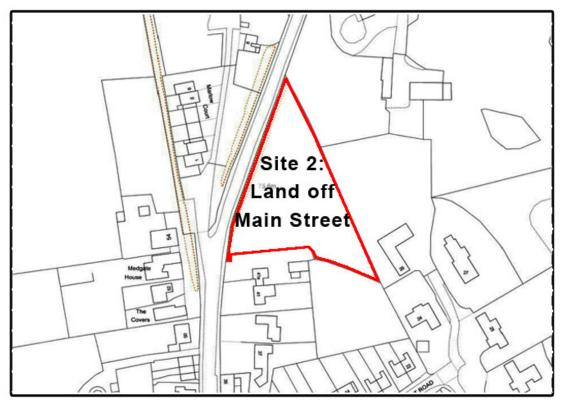


### Housing Allocations – Location Map

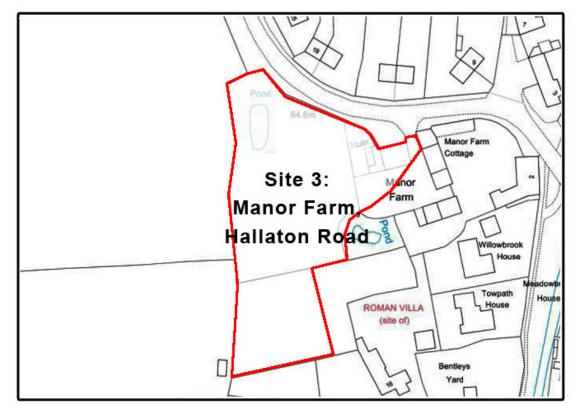
© Crown copyright and database right. All rights reserved (100057016) 2017 © Contains Ordnance Survey Data : Crown copyright and database right 2017



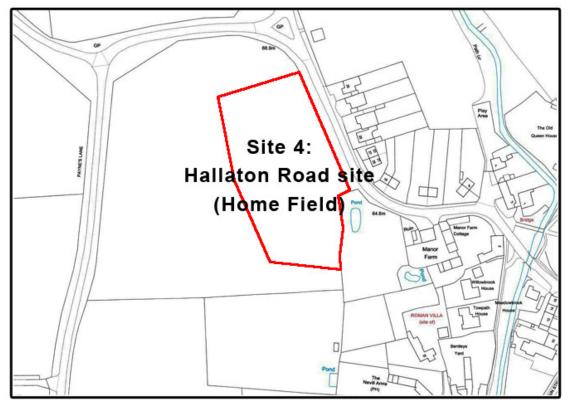
© Crown copyright and database right. All rights reserved (100057016) 2017 © Contains Ordnance Survey Data : Crown copyright and database right 2017



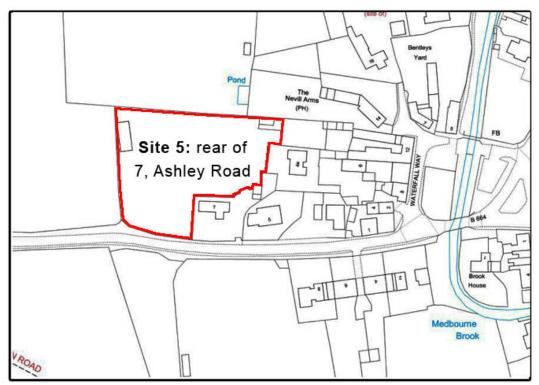
© Crown copyright and database right. All rights reserved (100057016) 2017 © Contains Ordnance Survey Data : Crown copyright and database right 2017



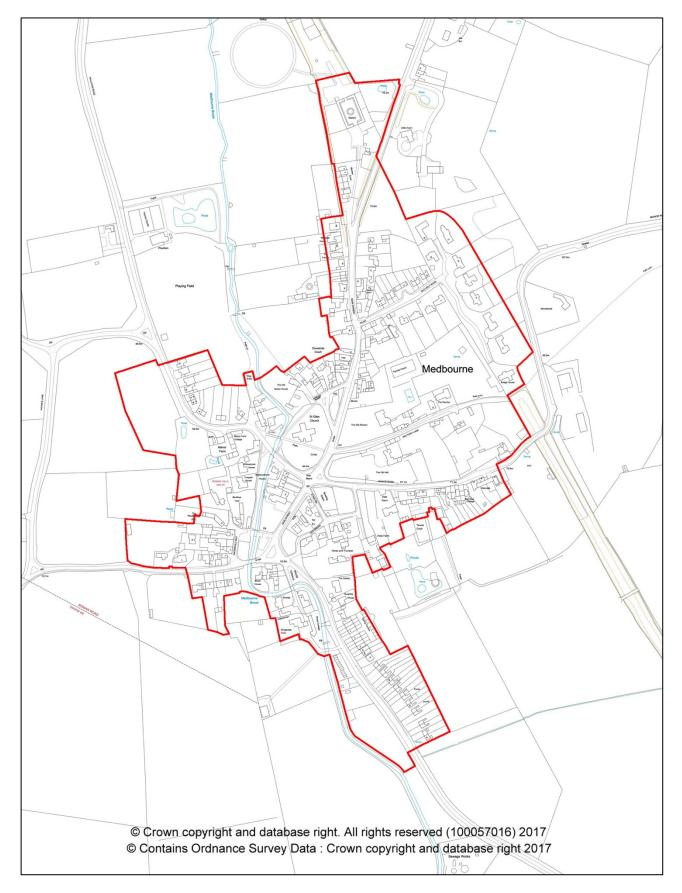
© Crown copyright and database right. All rights reserved (100057016) 2017 © Contains Ordnance Survey Data : Crown copyright and database right 2017



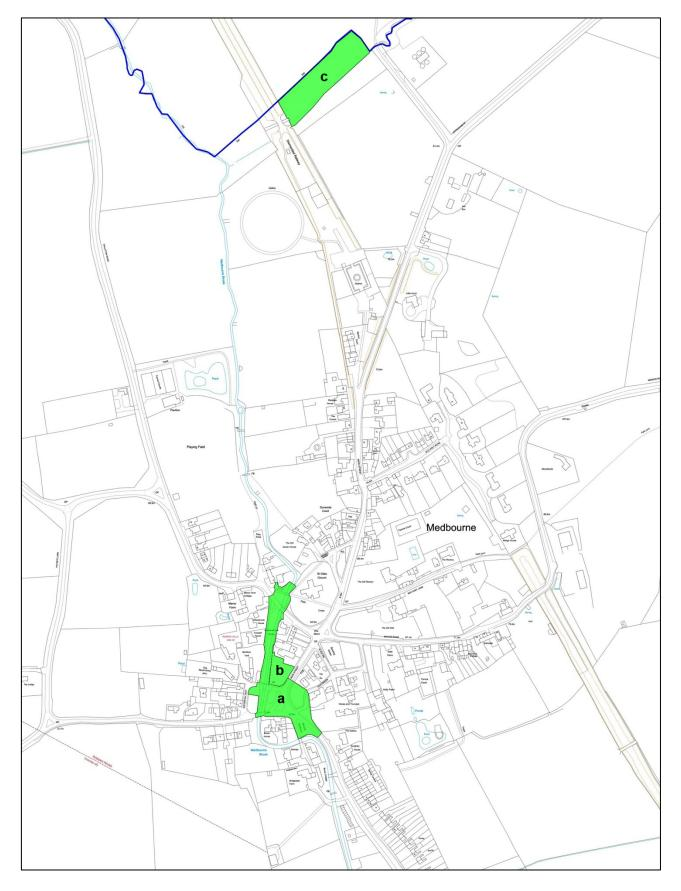
© Crown copyright and database right. All rights reserved (100057016) 2017 © Contains Ordnance Survey Data : Crown copyright and database right 2017



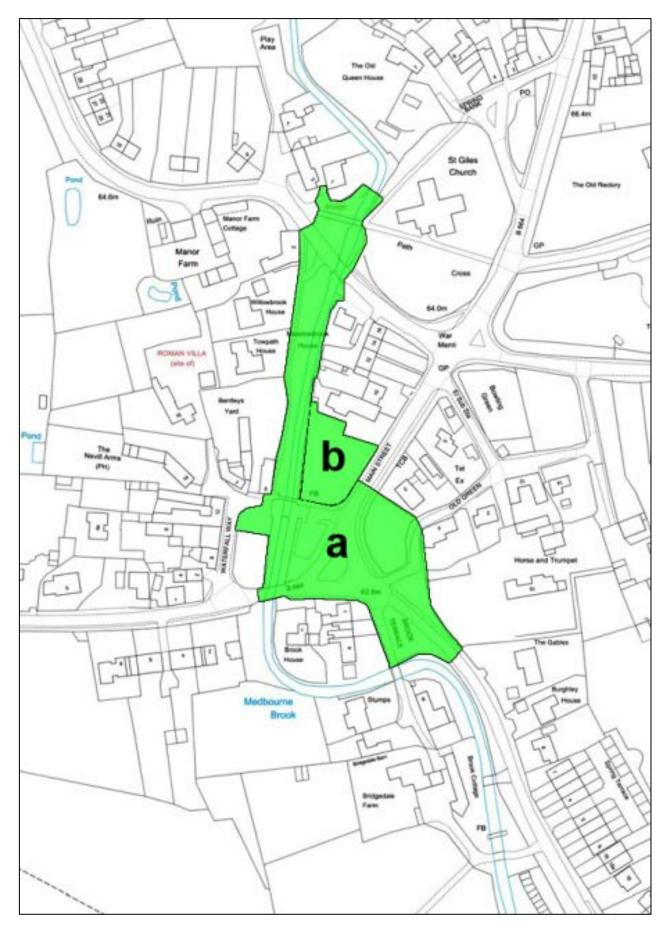
© Crown copyright and database right. All rights reserved (100057016) 2017 © Contains Ordnance Survey Data : Crown copyright and database right 2017



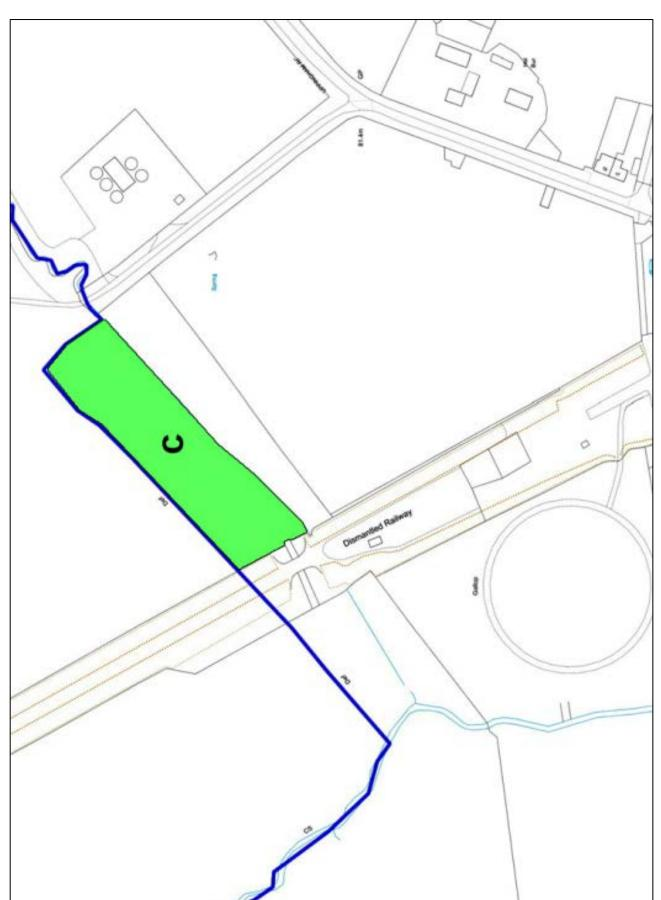
#### Limits to Development Map



### Local Green Space – Location Map

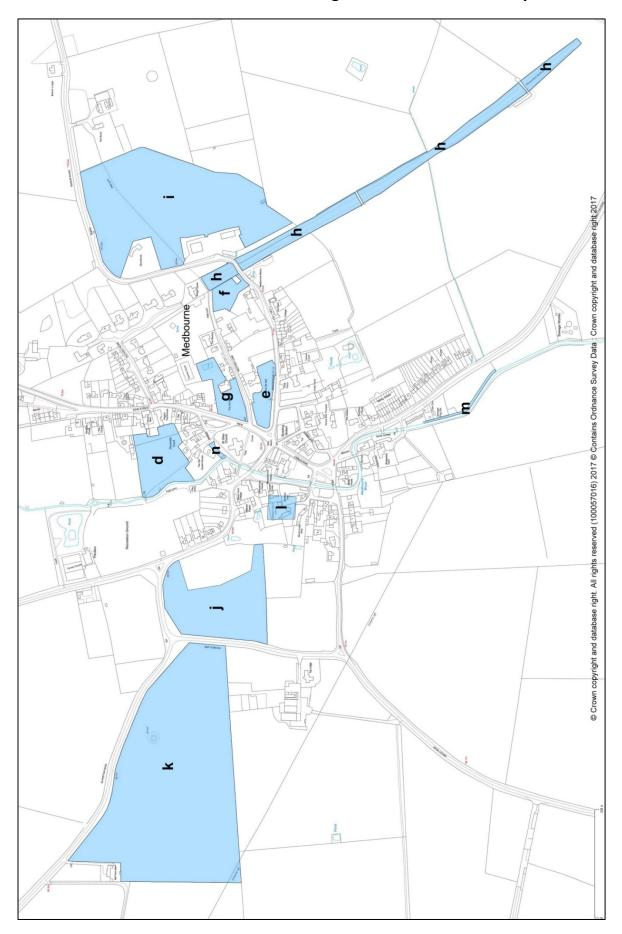


### Local Green Space – Site a and b Map

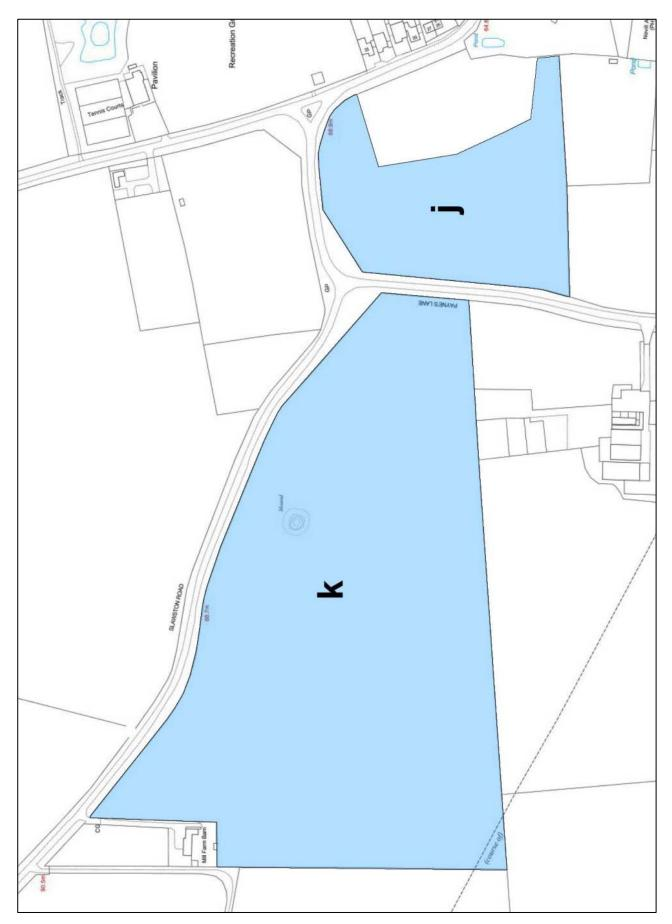


## Local Green Spaces – Site c Map

Appendix 13

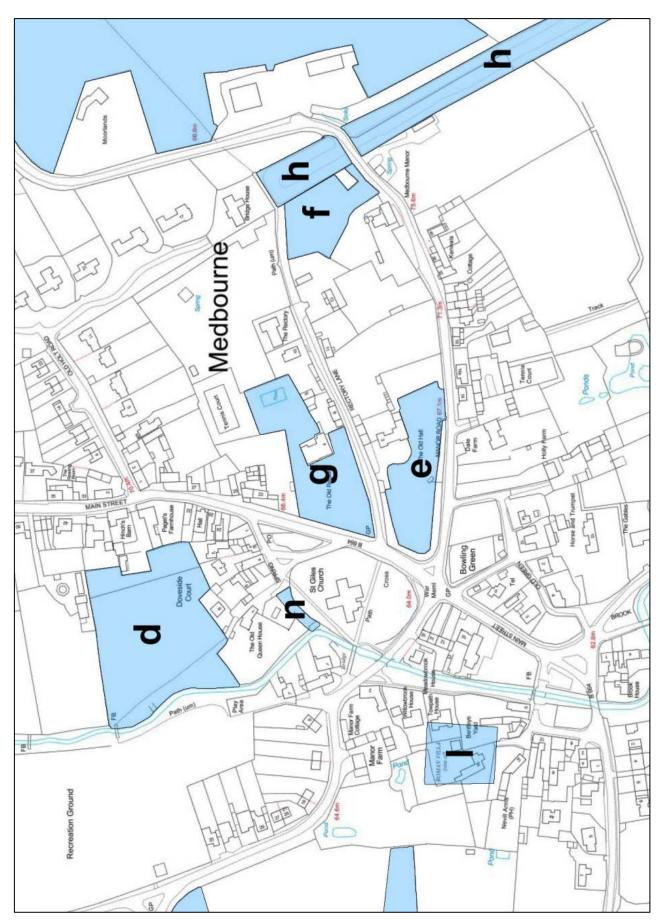


Other Sites of Environmental Significance – Location Map



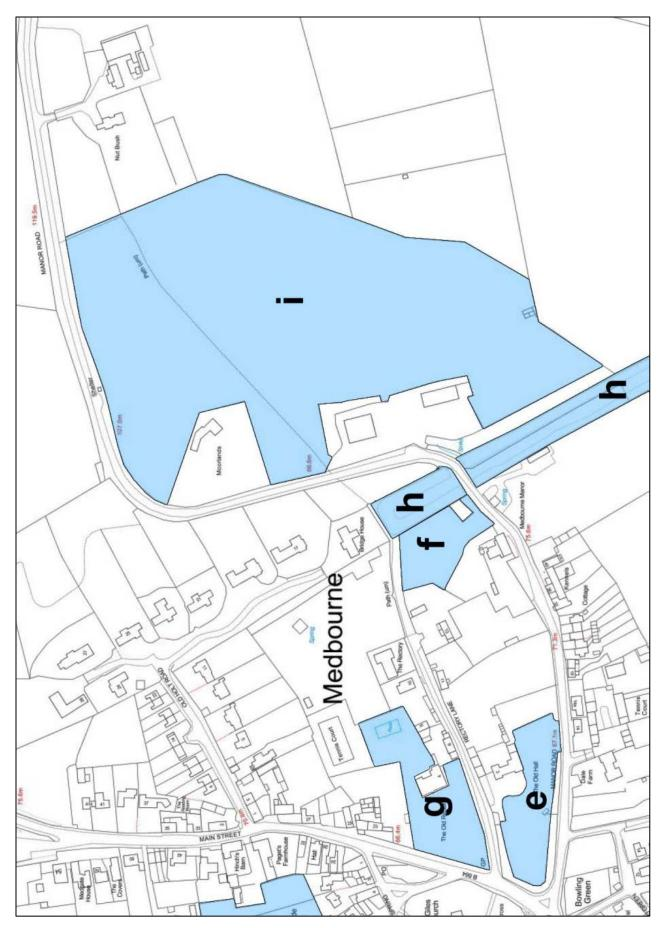
Other Sites of Environmental Significance – Sites j & k Map

Appendix 13

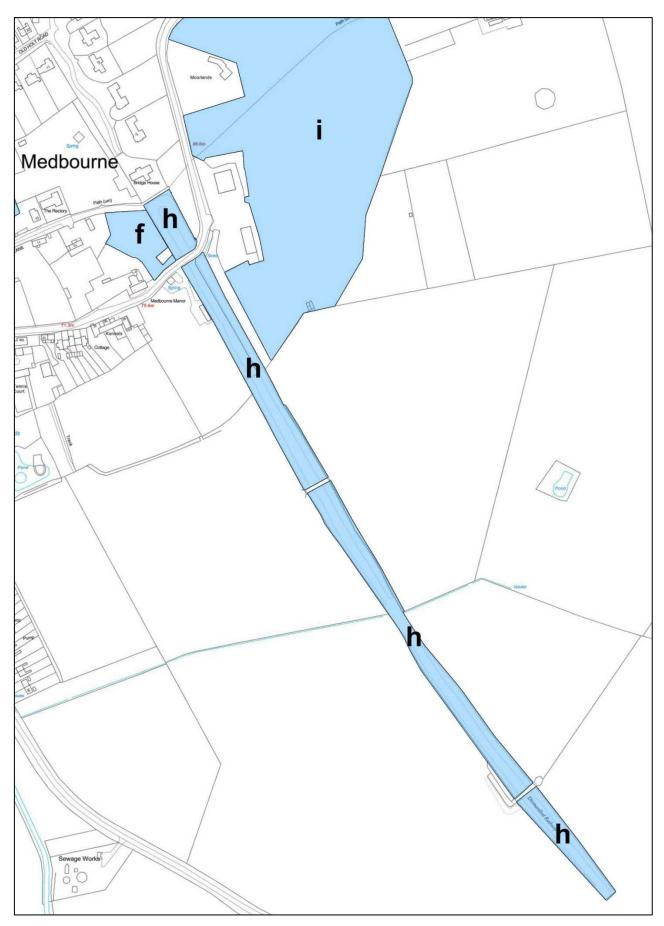


Other Sites of Environmental Significance – Sites d-h, l & n Map

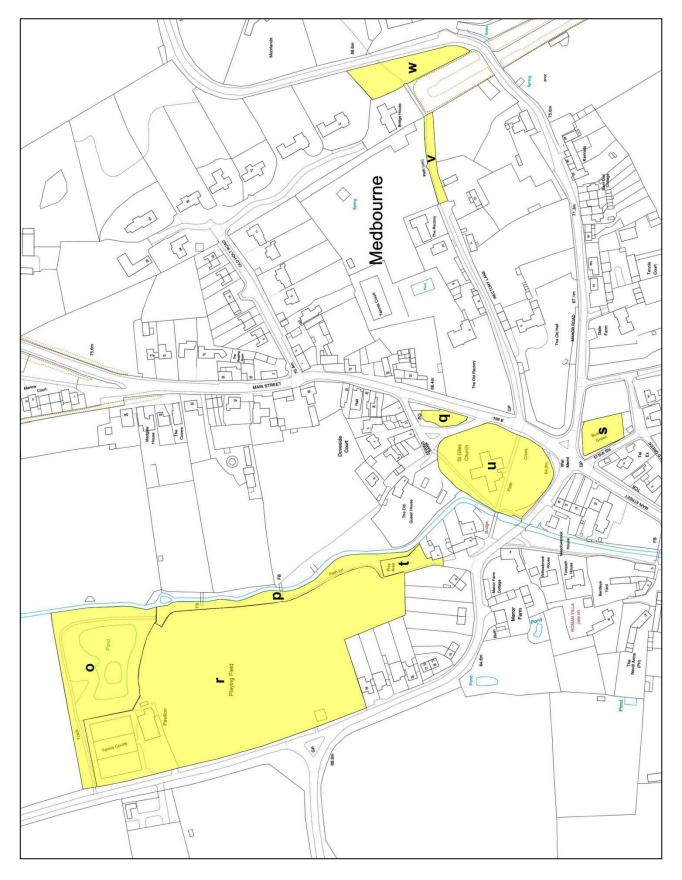
Appendix 13



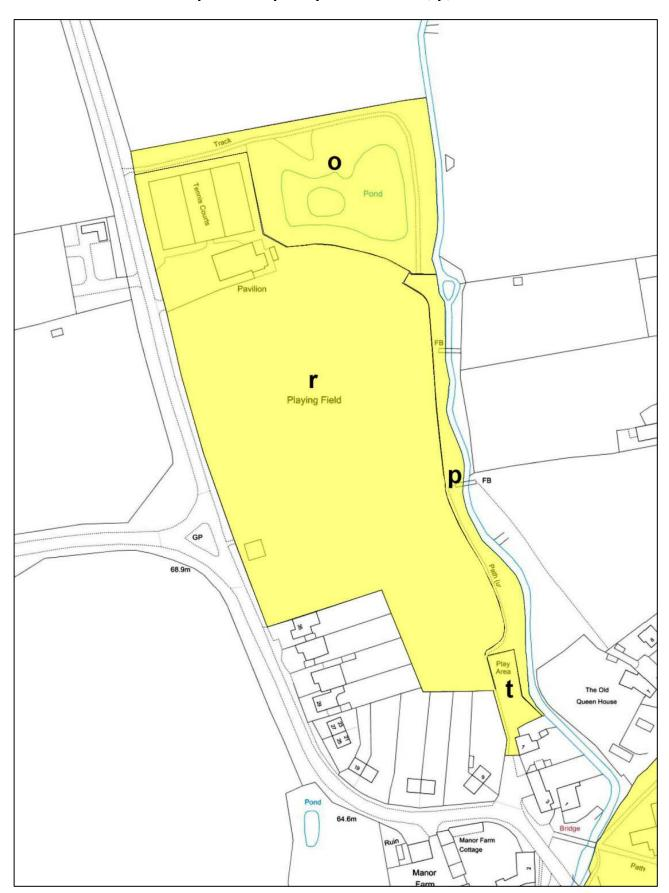
Other Sites of Environmental Significance – Sites e-i Map



Other Sites of Environmental Significance – Sites f, h and i Map

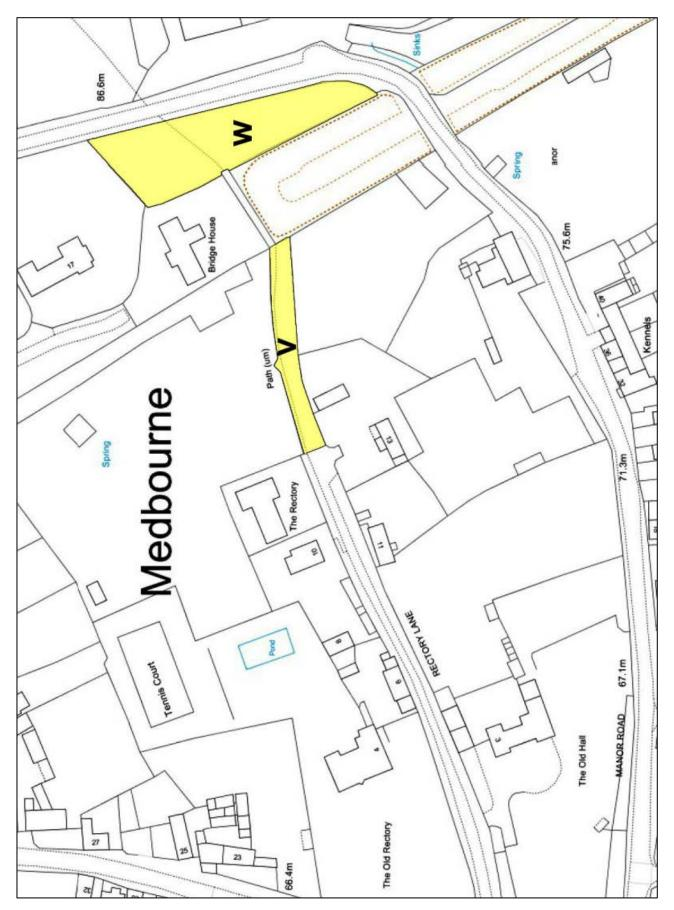


#### Important Open Spaces – Location Map

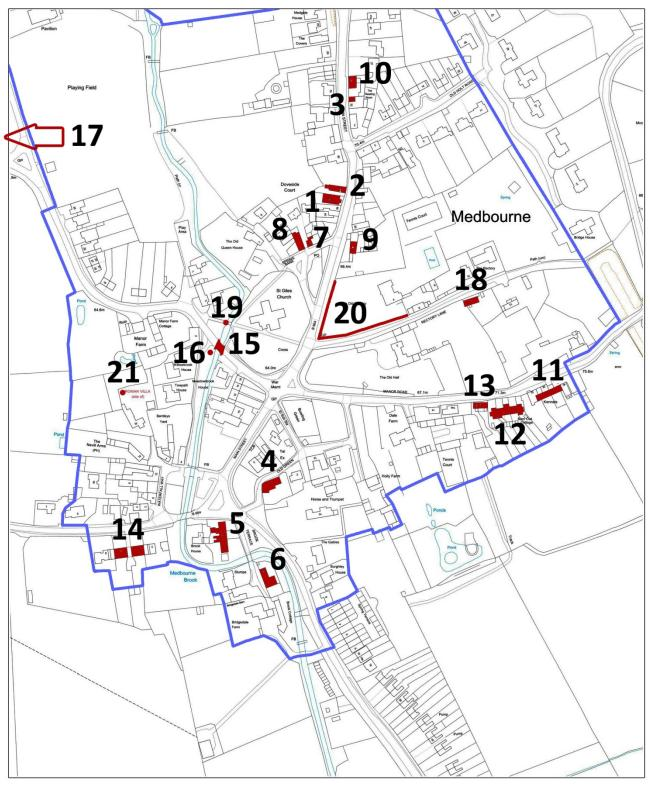


### Important Open Spaces – Sites o, p, r & t

#### Important Open Spaces – Sites q, s, t &u

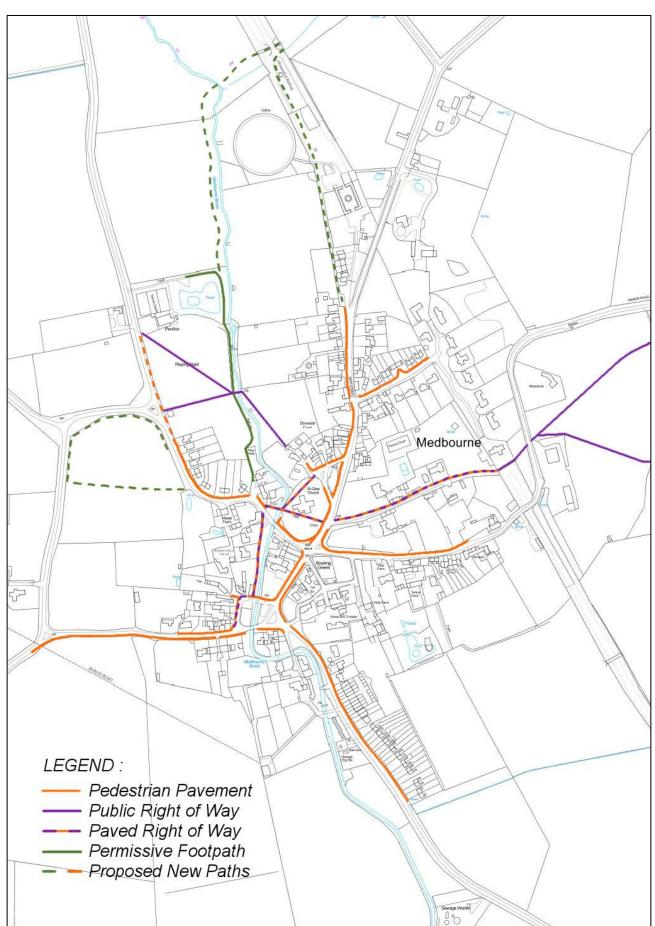


Important Open Spaces – Sites v & w



### Local Heritage List – Buildings and Structures Map

© Crown copyright and database right. All rights reserved (100057016) 2017 © Contains Ordnance Survey Data : Crown copyright and database right 2017



#### Pedestrian Footpaths and Rights of Way Map